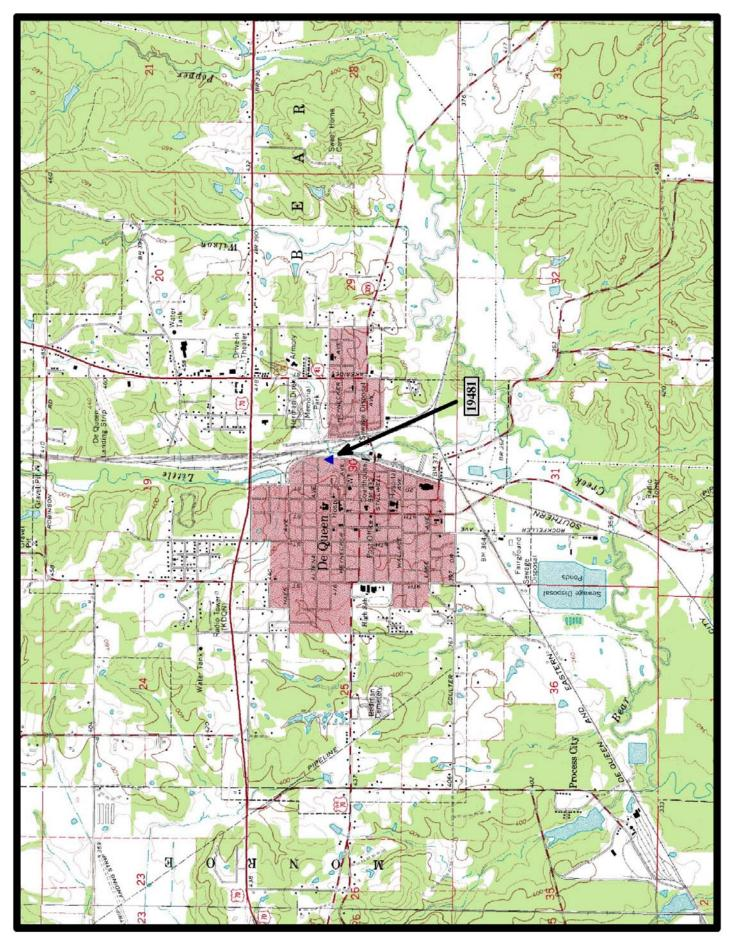


HISTORIC BRIDGE #19481 PORT ARTHUR ROAD SEVIER COUNTY

CONCRETE ARCH, DECK - CLOSED SPANDREL
CROSSES - LITTLE BEAR CREEK
DATE OF CONSTRUCTION – 1923
BUILDER - UNKNOWN
HISTORIC BRIDGE INVENTORY DATE - 2005
SHPO NUMBER – SV0101
HAER NUMBER DATE LISTED ON NATIONAL REGISTER LAT./LONG. 34:02:23.44, -94:20:12.09





HISTORIC BRIDGE #M1114 US 62 SPUR MARION COUNTY

CONCRETE ARCH, DECK - CLOSED SPANDREL

CROSSES - CROOKED CREEK

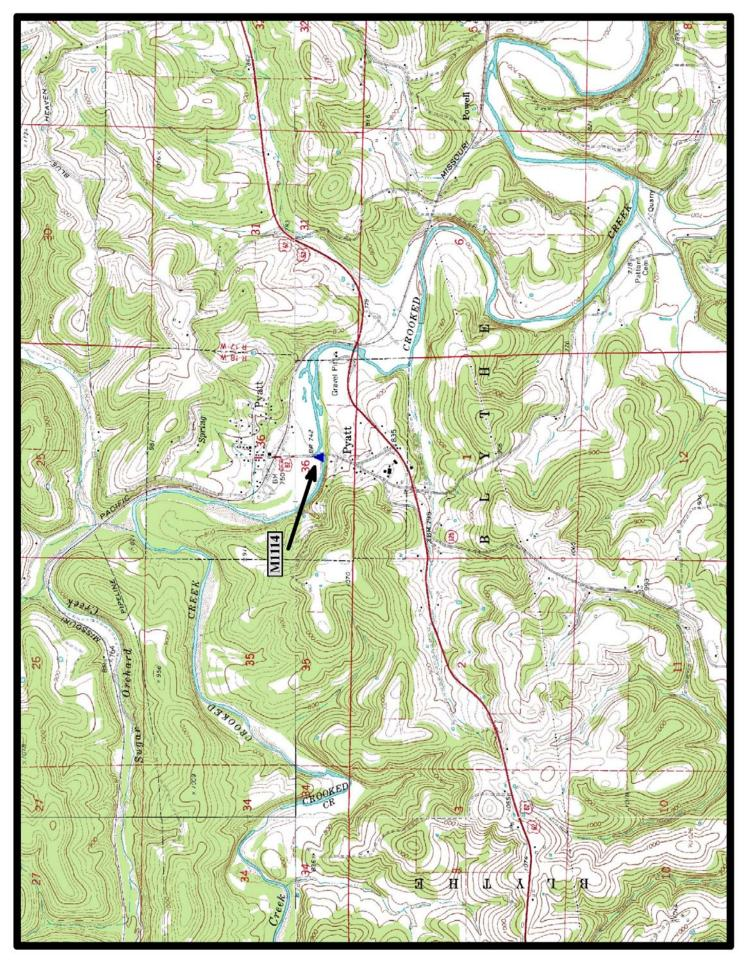
DATE OF CONSTRUCTION – 1924

BUILDER - SHULTZ CONSTRUCTION COMPANY, WICHITA, KS

HISTORIC BRIDGE INVENTORY DATE - 2005 SHPO Number – MR0055

HAER NUMBER -

DATE LISTED ON NATIONAL REGISTER - LAT./LONG. 36:14:54.01, -92:50:38.28





HISTORIC BRIDGE #M1319 US HIGHWAY 70B GARLAND COUNTY

CONCRETE ARCH, DECK - CLOSED SPANDREL

CROSSES - WEST GULPHA CREEK

DATE OF CONSTRUCTION – 1938

BUILDER - WORKS PROGRESS ADMINISTRATION (WPA)

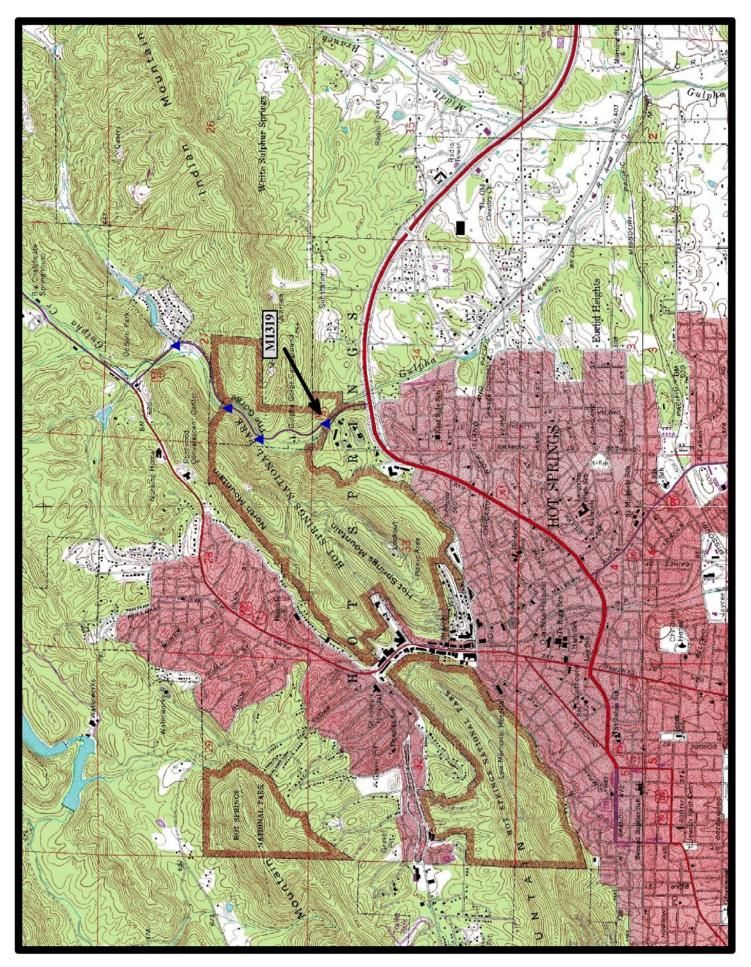
HISTORIC BRIDGE INVENTORY DATE - 2005

SHPO NUMBER – GA0242

HAER NUMBER - AR-104

DATE LISTED ON NATIONAL REGISTER -

LAT./LONG. 34:31:19.41, -93:02:05.01





HISTORIC BRIDGE #M1320 US HIGHWAY 70B GARLAND COUNTY

CONCRETE ARCH, DECK - CLOSED SPANDREL

CROSSES - WEST GULPHA CREEK

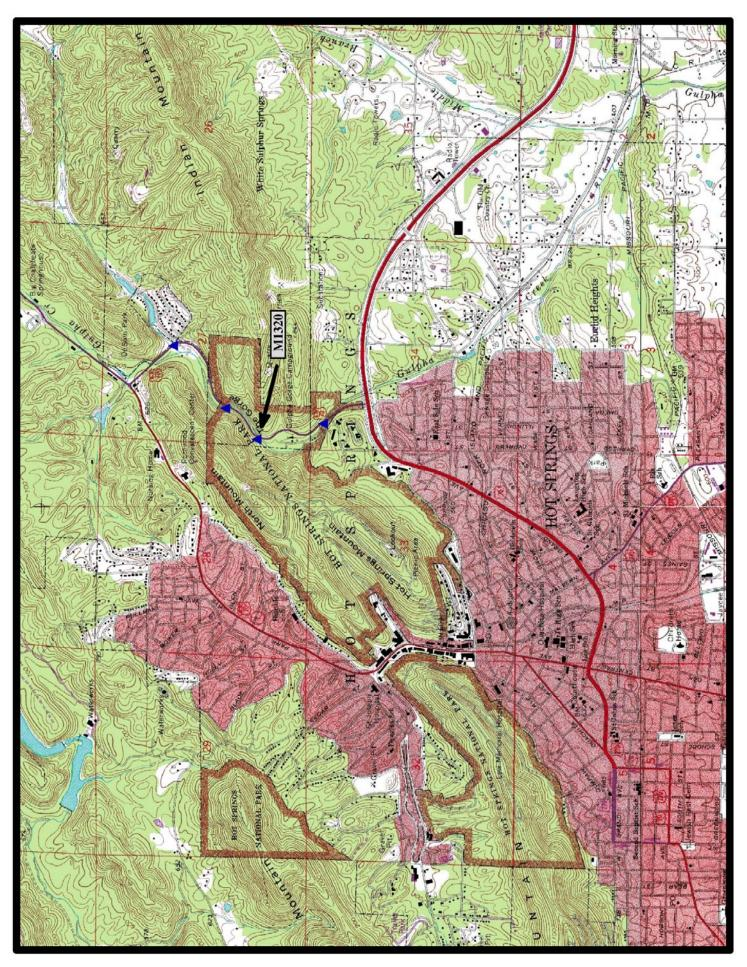
DATE OF CONSTRUCTION – 1938

BUILDER - WORKS PROGRESS ADMINISTRATION (WPA)

HISTORIC BRIDGE INVENTORY DATE - 2005 SHPO Number – GA0243

HAER NUMBER - AR-104

DATE LISTED ON NATIONAL REGISTER - LAT./LONG. 34:31:36.05, -93:02:09.75





HISTORIC BRIDGE #M1321 US HIGHWAY 70B GARLAND COUNTY

CONCRETE ARCH, DECK - CLOSED SPANDREL

CROSSES - GULPHA CREEK

DATE OF CONSTRUCTION – 1938

BUILDER - WORKS PROGRESS ADMINISTRATION (WPA)

HISTORIC BRIDGE INVENTORY DATE - 2005 SHPO Number – GA0244

HAER NUMBER - AR-104

DATE LISTED ON NATIONAL REGISTER - LAT./LONG. 34:31:43.92, -93:02:00.29

